

# America's Tiniest Newspaper



VOL. 9. NO. 23 (217) ALPINE, CALIF.

FRIDAY, SEPT. 16, 1960 10¢

# Ready for Big Water Vote

# 181 at New School

#### NO ORGANIZED OPPOSITION FOR ANNEXATION TO RIO

Enrollment for Monday, first day of school for the three Alpine plants, was 531 with 181 at the new Harbison Canyon areas, will culminate in the school.

"This was a great day" said Heights MWD and its annexed Supt. Clyde T. Gilley, "for the areas that were once the proposed first time in years there were east County MWD.

MODE ON PAGE 28

Ry this hallot will be decided

MORE ON PAGE 28 By this ballot will be decided



ARRIVE MONDAY MORNING AT NEW Water supply and numerous other HARBISON CANYON SCHOOL, ENDED things that are sure to follow DISTASTEFUL DOUBLE SESSIONS. the coming of ample water to NORMAN FOSTER WAS DRIVER OF THIS this area. AT BEAUTIFUL NEW PLANT.

joying the tropical atmosphere.

FIRST BUSLOAD OF STUDENTS TO Alpine's future progress, growth,

BUS THAT INAUGURATED ACTIVITIES At the same time several other areas nearby are to vote on this annexation which will give all the much needed allotment Just back from La Paz, Mexico of water from SD County Water is Blanche McCall and her mother Authority and the Metropolitan who spent last week there en- MWD of LA, which controls all

MORE ON PAGE 30

Any housewife will tell you that the most difficult meal for her to get is breakfast in bed.

JEANETTE C. HINKLE Real Estate & Insurance CASUALTY & FIRE

2101 HIGHWAY 80 ALPINE HI5-2502

# AERO DRIVE-IN

BOSTONIA

HI4-8800

NOW THRU TUESDAY
ROY HERSCH
LLOYD NOL AN
'CRAZY LEGS'
MARTHA HYER
RICHARD BURTON
'ICE PALACE'

SWAP MEET EVERY SAT. & SUN 9 to 5, 35¢ a car.

# EL CAJON THEATRE

HICKORY 4-3272 THURS. FRI. SATURDAY

LANA TURNER ANTHONY QUINN SANORA DEE JOHN SAXON

Portraitin Black

LLOYD NOLAN "MATTHEW CABOT" RAY WALSTUN
WESHIA GET
AND MY HOWS - AND ALSO
CO-STARRING RICHARD BASEHART



September Church Xmas

On the way to San Francisco for the Scandinavian Seaman's Mission, are 30 nice gifts which were wrapped at a "Christ-



HOTTEST DAYS OF SUMMER SAW CHRISTMAS TREE AND GIFTS AT CHURCH. LEFT, MRS. HARRY SPILLER, PRESIDENT, MISSIONARY SOCIETY AND MRS. R.C. BOSTROM, SOCIAL CHAIRMAN.

mas in September" party in the First Baptist Church of the Willows, reports officers of this new group, 2530 Hwy 80.

"Last year over 9000 young men were at the mission" says Mrs. Jeanette Hinkle, one of the workers, "and this year the average is 6 to 1100 every month. The work is carried on by the Rev. R. Olsen and Ingamar Nilsson who meet ships and take the boys on sight-seeing trips, shopping and so on, ending up at the mission for fellowship, and it is doing a lot of good".

Most of the lads are under

Most of the lads are under 20, and many never return to Europe, some settle on this coast, so the Christmas event is a big one for them.

WE GIVE 2:34. GREEN STAMPS REVERE WARE- Sauce Pan  $1\frac{1}{2}$  Qt.

Reg. Price \$6.75. Special \$4.99

Alpine Hardware & Dept. Store

H15-2406

P.O. Box 118

2218 Hwy 80



The money the other fellow has is capital; getting it away from him is labor.


AT DESCANSO'S CHURCH BARBECUE DR. H.C. MERIGAN. EC DENTIST, AND WIFE, WHO HAVE LARGE RANCH NEARBY. ENJOYED FEAST

# CHET BROWN

Licensed Electrical Journeyman
ELECTRICAL
WIRING & REPAIRS
H15-2491

SOME LIKE IT HOT...
BUT IF YOU LIKE IT COOL

# ARE CONDITION!



Life is a breeze in an air conditioned home. Air conditioning cools the air, purifies it, controls humidity. The whole family stays happier, healthier.. the house stays cleaner, fresher. Air condition now—one room or every room. And investigate the advantages of central, year-round air conditioning which cools in summer, heats in winter.

Remember—when it comes to comfort, air conditioning makes the difference!

AIR CONDITIONING DIVISION
BUREAU OF HOME APPLIANCES
OF SAN DIEGO COUNTY

# EDITORIAL

#### THEALPINESUN

America's timest new spaper!

HICKORY 5.2415 GO 2394
PUBLISHED SEMI-MONTHLY ON FRIDAY
10¢ A COPY BY MAIL, \$2. YEAPLY
2255 TAYERN RO. MAIL: FT. T. BC. 185

ALPINE, SAN DIEGO COUNTY, CALIFGRNIA OWNED BY HEALTH DEFENSE LEAGE: INC CLARKE INVINE, EDITOR & PUBLISHER ALIGE INVINE, ART & COMPOSITION

PRINTED BY PHOTO-GEFSET ON OUR RANCH EST JAN 1952. ADJUDGED 11-12-59 IN SUPERIOR COURT NO 238120 FOR LEGAL

SECOND CLASS MAIL PRIVILEGES ACTION PRIZED AT ALPINE. CALIF

MEMBER CO. NEWS SERVICE ADS. NEWS & SUBS TAKEN AT ISOBEL'S GIFT SHOP, 2249 HWY 80.

#### W. L. WEEKS CONST. CO.

General Contractor

COMMERCIAL RESIDENTIAL REMODELING

ALPINE

H15-2226

#### Alpine

# THRIFT SHOP

We Buy, Sell & Trade

TV . \$29.95 & UP BERNIE & FRAN BECHARD 1945 Hwy 80, H15-2270 Alpine

# Don't Let Illusions Insult Intelligence

Today millions are going back to school. Young and not so young are taking up learning. Even a lot of oldsters, and not so old, are, if alert, still learning.

To the intelligent person,


To the intelligent person, the thinker, school, whether it be academic or the wide world, offers thousands of solutions to our everyday problems. How may we know the real thing from the host of illusions that confront us every day?

Take our Olympic athletes, and others that rely on physical fitness, alert minds, thinking processes. Illusion is darted at us every minute from Radio, TV, newspapers, magazines, billboards and even our friends.

The illusion-thought would have us believe that smoking and drinking mean success, social prominence and good times, when nearly the opposite is true. The alert student or businessman cannot be fooled by repetitious urgings of these ads to drink this, smoke that, eat such. The wise person thinks these things out for himself, by studying, and reading the lives of great men and women who, by abstinence, have won fame and fortune without them.

Yes, for real happiness, and health, which is a priceless possession, you will have a permanent, abundant, satisfying asset that none can take from you, and the olcer you grow, the more valuable it will be.

# **COMPLETE FENCING**



American Fence Co.

327 Cypress Lane H12-3396

CHAIN LINK - REDWOOD

BLOCK WALLS

FREE ESTIMATES

# DO YOU NEED WATER?

Be it a new well installation, or simply testing, replacements or repairs, whatever your problem, we can be of service. Regardless of terrain, soil condition or location, we can help bring water to the area where you need it the most. With the most up to date, completely adequate equipment, and the "know how" our service will cost you far less in the long run.

Let us know your needs, and we will give you a free, fair estimate, tailor made to your specific requirements.

No job too big or too small

Write or Call for FREE ESTIMATE

1025 East Main St. EL CAJON

**Hickory 4-2149** 

(We're as near as your Telephone)





# J. H. McKie, Jr. REALTOR

2355 HIGHWAY 80

P. O. Box 398 ALPINE. CALIF. ELSIE HOFFMAN, ASSOCIATE HICKORY 5-2217

# TV REPAIR SERVICE

Over 35 Years in Radio & TV GUARANTEED REPAIRS ON ALL MAKES GEORGE LENGBRIDGE H15-3885

ENROLLMENT AT NEW HARBISON IDEAS, EQUIPMENT, LIGHTING, ETC.

Mrs. Ed Nixon is visiting her daughter in Oakland where she plans to spend several weeks.

# Evelyn's **BEAUTY SHOP**

PERMANENTS FROM \$5.50 UP

ALWAYS OPEN THE TUESDAY BEFORE ALL HOLIDAYS

CLOSED TUESDAY H14-4294 2030 CREST DR., SUNCREST

MODEL CONTEST AT

# Isobel's Gift Shop

- 1. Each model you enter will cost you a dime, you are allowed to enter only two models.
- 2. All models must be either a car or boat.

MODELS WILL BE JUDGED ON OCT. 1, 1960

NOW TAKING YOUR NEW & RENEWAL, SUBSCRIPTIONS

ALSO CLASSIFIED ADS FOR THE ALPINE SUN

2249 Hiway 80, Alpine

BUY IT IN ALPINE!

H15-3106



CASINO INN. 1155 HWY 80. RECEIVED ITS DANCING PERMIT. LOCAL TALENT, HERE ARE THREE FROM LEFT. JIM LUEY OF SPRING VALLEY. A CHAMPION GUITARIST FROM HAWAII: ROBERT BROWNE. ALPINE NEWCOMER OF 2405 TAVERN ROAD, AND LOUIS WOOD, OF SD. THEY PLAY SWEET WESTERN AND HAWAIIAN TUNES, HAVE ONE OTHER MEMBER. SONNY ARNWINE OF CASA DE ORA.

#### READY FOR SATURDAY WHIRL

They plan a big time in Campo tomorrow night at the Harvest Dance of the mt. whirlers square Dance Club at the clubhouse, invites Mrs. Alden Farris, publicity chairman.

#### KARI JEWELERS

WE TEACH THE WATCH TO TICK A FINLAND TRAINED EXPERT 30 YEARS EXPERIENCE

ALL KINDS WATCHES AND CLOCKS REPAIRED

ALL WORK GUARANTEED

H14-7304

116 PRESCOTT EL CAJON, CALIF.

SUBSCRIBE TO THE SUN, \$2 A YEAR

# earn more



Member Federal Deposit Insurance Corporation 1402 EAST MAIN ST., EL CAJON



# BLUE ROCK AUTO SERVICE

2151 Hwy 80 Opp. Postoffice HI 5-9586 or 2132

By Cynthia Irvine Age 12. 7th grade



Betsy and Barry McCall got to spend the last week of their vacation at Lake Tahoe with their dad and grandmother and her sister from Georgia. One of their borders Cathy Lander got to go too. They camped out and had a lot of fun.

Kenny Freedman left last relatives. Sunday for military academy in Jerry Web Long Beach. He gets to go there

> SAVE ON GASOLINE ALPINE ROCKET Self-Serve

2038 Hwy 80

H15-2317

H. A. McKaskle General Contractor

> Carpentry And Concrete Work

HI5-3840 Rt. 1. Box 324BB Alpine

EAST CO. FAIR BAR-B-O

Sunday the 25th will see the annual fund raising barbecue at the Youth Center to raise money for prizes at the East County Fair in EC next season. Sponsors are the YC, Volunteer Firemen and the JC's of EC.

Diann Pekary is home from her vacation in Canada. She spent the whole summer up there seeing her grandmother and all of her

Jerry Webb called Mama Monday and told us their cow Elsie had and then next year can go to its baby the day school opened the military one in Carlsbad. so Mike named it Teachers' Pet. It is a little heifer and maybe they will keep it.

Mama finally got a clarinet for Cecile. Now she is looking for another one for Celeste. We are all going to be in the Alpine Band.

Linda Tyler called me and said she wouldn't be in school Monday. They moved to Lakeside but at least they didn't sell all their property and maybe will come back here

Don't forget kids to come to Brian Pierce's Horse Show tomorrow at 10. He lives at Alpine Oaks Ranch on South Grade Road across from the Button Box. All of the classes are free and I know we will have a good time. He even is going to give ribbons. After a fortnight's leave, School, Memphis, will go to David Kramer is visiting his Glynco, Brunswick, Ga., for folks off Foss Road. He finished further work. studies at Aviation Electronics

#### McGUFFIE'S SUNDRIES

MEDICAL PREPARATIONS - VITAMINS COMPLETE LINE OF REVELON PRODUCTS

FOUNTAIN LUNCH

PAY LIGHT & PHONE BILLS HERE

2363 HWY 80

H15-2121



LARGE AND SMALL
PARTIES AND BANQUETS

HELEN THOMSEN'S Cafe del Roy More

> OPEN EVERY DAY BE-4-2141

House of Hospitality San Diego, California

# and Valley Chapel



624 El Cajon Boulevard

El Cajon, California



**GEORGE ROACH** President and Director El Cajon Mortuary

- Licensed Ladv Embalmer
- All Veterans Benefits Available
- Completely Air-Conditioned
- Funeral Insurance and Pre-Need Trust Accounts

HI 2-6677

# he Meachum Co.



Complete Line of Home Furnishings Nationally Advertised Appliances

Inlaid Linoleum Print Linoleum By the Yard

Free Delivery


Window Shades Custom Made While You Wait

Hickory 2-2555

AMPLE FREE PARKING IN REAR

225 W. Main

El Cajon



CLASSIFIED ADS IN THE SUN HELP SELL UNWANTED ARTICLES, TRY ONE. ONLY 30¢ A LINE.

> ALPINE OUTPOST

# Market-Trailer Park

Beer - Wine 4008 Hwy 80, 2 mi E of Alpine Near the Willows

FAMILY OF NEWCOMERS IS CLIFFORD BROWNES, 2405 TAVERN ROAD, WHO BOUGHT THE STIEHM PLACE. TOP ROW, FROM LEFT; ROBERT, BROWNE, SKIPPY, LOWER ROW, MRS. BROWNE, DON WESTCOTT, WHO MOVES HERE SOON FROM LM. HIS DAUGHTER, MRS. BEVERLY LEONARD AND 11 MONTHS OLD SON RICKEY, VISITING HERE FROM THE BROWNE'S OLD HOME, BINGHAMTON, NY. MRS. BROWNE HOLDS TINY. A MINIATURE DACHSHUND. THE FAMILY LOVES RIDING, HAS FIVE FINE

Admitted for the coming school year at UC in Davis is George F. Landt, Alpine, who will major in prevet medicine. He is a 1960 graduate of ECVHS.

# The Flower Pot

HI3-1070, Eves. HI4-6950

Lee Buckingham, Mgr.

COMPLETE STOCK OF FRUIT & SHADE TREES

A Beautiful Selection Bird Baths **4.75** TO **\$17.95**SPECIAL-- Shade Trees...5-gal. size, \$2.95

13767 Hwy 80

Johnstown

#### LEGAL NOTICES

AN ORDINANCE OF THE BOARD OF DIRECTORS OF RIO SAN DIEGO MUNICIPAL WATER DISTRICT GRANTING A PETITION PROPOSING ANNEXATION OF CERTAIN AREAS DESIGNATED AS RIO SAN DIEGO MUNICIPAL WATER DISTRICT NO. 3 ANNEXATION, TO RIO SAN DIEGO MUNICIPAL WATER DISTRICT AND CONCURRENTLY THEREWITH TO SAN DIEGO COUNTY WATER AUTHORITY AND THE METROPOLITAN WATER DISTRICT OF SOUTH-TERN CALIFORNIA, SUBJECT TO CERTAIN TERMS AND CONDITIONS; DESCRIBING THE TERRITORY SO PROPOSED TO BE ANNEXED; SETTING FORTH THE SAID TERMS AND CONDITIONS FIXED AND SO PROPOSED TO BE ANNEXED; SETTING FORTH THE SAID TERMS AND CONDITIONS FIXED AND IMPOSED BY THE BOARDS OF DIRECTORS OF RIO SAN DIEGO MUNICIPAL WATER DISTRICT, SAN DIEGO COUNTY WATER AUTHORITY AND THE METROPOLITAN WATER DISTRICT OF SOUTHERN CALIFORNIA; GIVING NOTICE, PROCLAIMING AND PROVIDING FOR THE HOIDING OF A SPECIAL MUNICIPAL WATER DISTRICT ELECTION FOR THE PURPOSE OF SUBMITTING TO THE QUALIFIED VOTERS OF SAID TERRITORY THE PROPOSITION OF ANNEXING SAID TERRITORY TO RIO SAN DIEGO MUNICIPAL WATER DISTRICT AND CONCURRENTLY THEREWITH TO SAN DIEGO COUNTY WATER AUTHORITY AND THE METROPOLITAN WATER DISTRICT OF SOUTHERN CALIFORNIA, SUBJECT TO THE TERMS AND CONDITIONS FIXED BY THE BOARD OF DIRECTORS OF RIO SAN DIEGO COUNTY WATER AUTHORITY ANTER DISTRICT, AND SUBJECT TO THE TERMS AND CONDITIONS FIXED BY THE BOARD OF DIRECTORS OF SAN DIEGO COUNTY WATER AUTHORITY, AND SUBJECT TO THE TERMS AND CONDITIONS FIXED BY THE BOARD OF DIRECTORS OF SAN DIEGO COUNTY WATER AUTHORITY, AND SUBJECT TO THE TERMS AND CONDITIONS FIXED BY THE BOARD OF DIRECTORS OF SAN DIEGO COUNTY WATER AUTHORITY, AND SUBJECT TO THE TERMS AND CONDITIONS FIXED BY THE BOARD OF DIRECTORS OF THE METROPOLITAN WATER DISTRICT OR SOUTHERN CALIFORNIA, ESTABLISHING VORTING EMERICANCE FOR THE BUARD OF DIRECTORS OF THE METROPOLITAN WATER DISTRICT OF SOUTHERN CALIFORNIA; ESTABLISHING VOTING PRECINCTS FOR
THE PURPOSE OF SUCH SPECIAL ELECTION;
DESIGNATING THE POILING PLACES THEREOF;
APPOINTING BOARDS OF ELECTION FOR SAID
VOTING PRECINCTS; FIXING THE COMPENSATION
OF THE ELECTION OFFICERS; AND, PROVIDING
FOR THE CANVASS OF RETURNS OF SAID
ELECTION.
BE If ORDAINED BY THE BOARD OF DIRECTORS BE IT ORDAINED BY THE BOARD OF DIRECTORS OF RIO SAN DIEGO MUNICIPAL WATER DISTRICT,

ORDINANCE NO. 8

OF RIO SAN DIEGO MUNICIPAL WATER DISTRICT, as follows:

WHEREAS, Rio San Diego Municipal water District, pursuant to Resolution No. 90 passed and adopted March 8, 1960, applied to the Board of Directors of San Diego County Water Authority for consent to annex the lands hereinafter described concurrently with their annexation to Rio San Diego Municipal Water District, and

WHEREAS, the Board of Directors of The Metropolitan Water District of Southern California did adopt its Resolution No. 5754 on August 9, 1960, whereby its consent to such annexation upon certain terms and conditions was granted,

WHEREAS, the Board of Directors of San Diego County Water Authority aid adopt its Resolution No. 620 on August 18, 1960, whereby its consent to such annexation upon certain terms and con-

annexation upon certain terms and conditions was granted, and
WHEREAS, the petition of H.R.
BESSE, et al, praying for the annexation
of lands hereinafter described to Rio
San Diego Municipal Water pistrict and
their concurrent annexation to San Diego
County Water Authority and to The Metropolitan Water District of Southern
California, was filed with the Secretary
of Rio San Diego Municipal Water District
on the 15th day of April, 1960, at five
(5) o'clock P.M., and
WHEREAS, the Registrar of Voters
in and for the County of San Diego, on
the 21st day of April, 1960, issued his
certificate that Two Thousand Three
Hundred and Ninety-Nine (2,399) voters
within the areas seeking to be annexed
voted in the last election for the office
of Governor of the State of California,

of Governor of the State of California,

held on the 4th day of November, 1958,

WHEREAS, the Secretary of the Board of Directors of Rio San Diego Municipal Water District, on the 21st Municipal Water District, on the 21st day of April, 1960, issued his certificate that said petition of H.R. BESSE, et al, was signed by Three Hundred and Seventy-Five (375) duly registered voters residing within the areas seeking annexation; that said Three Hundred and Seventy-Five (375) voters comprise at least ten (10) percent of the number of voters within said territory voting for all candidates for the office voting for all candidates for the office of Governor of the State of California at the last such election held on the 4th day of November, 1958; that said petition is sufficient, and

WHEREAS, such annexation does appear to be feasible and in the best interests of Rio San Diego Municipal Water District and the areas proposed to be annexed and the residents, citizens

to be annexed and the residents, citizens and taxpayers thereof;
NOW, THEREFORE, the Board of Directors of Rio San Diego Municipal Water District pursuant to the provisions of Section 27 of the Municipal Water District Act of 1911, as amended, hereby finds, determines and orders as follows:
Section 1. That a petition was filed by H.R. BESSE, et al, with the Secretary of Rio San Diego Municipal Water District on April 15. 1960. seeking

Water District on April 15, 1960, seeking annexation of certain unincorporated areas to said Rio San Diego Municipal Water District and concurrently there-Water District and concurrently therewith to San Diego County Water Authority and The Metropolitan Water District of Southern California. Said areas seeking to be annexed are designated as Rio San Diego Municipal Water District No. 3 Annexation, Parcel No. 1 and Parcel No. 2, and are more particularly described in Section 2 hereof; that said petition was signed by duly registered voters residing within said areas seeking to be annexed numbering at least ten (10) be annexed numbering at least ten (10) percentum of the number of such voters voting for all candidates for the office of Governor of this State at the last general election prior to the filing of said petition.

Section 2. That the boundaries of the areas designated as Rio San Diego Municipal Water District No. 3 Annexation sought to be annexed as set forth in said petition are:

#### LEGAL DESCRIPTION OF RIO SAN DIFGO MUNICIPAL WATER DISTRICT NO. 3 ANNEXATION

PARCEL 1:

All that real property in the County of San Diego, State of California, more particularly described as follows:

Beginning at a point on the boundary of Helix Irrigation District and the San Diego County Water Authority, being a point on Course No. 106 of Parcel 1 of the Boundary Description of Helix Irrigation District, dated January 28, 1958, and recorded January 30, 1958, in Book 6930, at page 359 of the Official Records of the County of San Diego, said point also being at the intersection of the Northerly right of way line of the San Diego Flume Company as said Flume is shown on Subdivision of the "S." Tract of the Rancho El Caion a cording to map thereof in Book 170, page 71 of Deeds. also as said right of way line is shown on Record of Survey Map No. 1634, on file in the office of the Recorder of said County, with the center line of the road which forms the Easterly and Southeasterly boundary of Lots 3, 4 and 5 in Block 41 of aid "S" Tract;

. Jeliv i nence. aiving un obunda, lingation District and said San Diego Counts Water Authority, and along the center line of County Road, as shown on Map No. 1249, filed in the office of the County Recorder, County of San Diego, on Anril 11, 1910, the following courses:

1. South, 30° West. 277.87 feet; 2. South 5° East, 440 feet;

3. South, 15° West, 1,240 feet;

4. South, 49° West, 480 feet; 5. South, 25° West, 300,00 feet; 6. South, 13° 30' West. 350.00 feet;

7. South, 82° West 200.00 feet: 8. North 71° 50' West 430.00 feet; 9. South, 73° 10' West 350.00 feet;

10. South. 42° 40' West, 511.40 feet to the most Easterly corner of a parcel of land described in Deed to Ed Fletcher, recorded March 28,

1910, Book 491, page 54 of Deeds, records 25. Easterly along said parallel line to a point of said County;

Thence, leaving said County Road and continuing along said boundary of Helix Irrigation District and the San Diego County Water Authority the following courses:

11. South, 78° 16' West 311.70 feet to the most 27. Easterly parallel with said parallel line, Westerly corner of said land conveyed to Ed Fletcher, being also a point on the Northerly line of land described in Deed to A. I. Tadlock and wife, recorded May 3, 1910, in Book 490, Page 220 of Deeds, records of said County and shown on Record of Survey, Map No. 3306, filed March 1, 1954, in the office of the Recorder of said County;

12. North 64°36' West along said Northerly line of said Tadlock land to the North and Westerly right of way line of the San Diego Flume Company shown on said Map, Sub-division of "S" Tract;

13. In a general Southerly and Westerly direc-

tion, along said North and Westerly right of way line of San Diego Flume Company to the Northeasterly line of Lot 2, Block 40, as shown on said Map of the Subdivisions of the "S" Tract;

14. Southeasterly along said Northeasterly line of said Lot 2 to a point distant thereon, 447 feet from the Southeasterly line of the San Diego Flume Company's right of wayr as

said right of way is shown on the Map, of the Subdivision of the "S" Tract of the Rancho El Cajon, in Deed Book 170, Page 71. Records of said County; South, 59° 52' West at right angles to the

Northeasterly line of said Lot 2, a distance of 314 feet;

16. North 30°08' West, to an intersection with the center line of the road bounding said Block 40 on the Northwest, as said Block 40 and said road are shown on said Map of the Subdivision of the "S" Tract;

17. Southwesterly along the center line of said road to a point North 43°50' East 158 feet from the Northwesterly corner of said Lot 2, Block 40;

18. South 24°52' East 880 feet to a point on the Northwesterly line of said Flume right of

19. South 49°24' West, 157.5 feet along the Northwesterly line of said Flume right of way to a point on the Northeasterly line of Lot 1 of said Block 40;

20. Southeasterly along the Northeasterly line of said Lot 1 and its Southeasterly prolongation to the center line of the road bounding said Lot 1 on the South;

21. Westerly along the center line of said road to a point on the center line of the road bounding Lot '3, Block 39, of said Subdivi-sion of the "S" Tract on the East;

22. Southeasterly along the center line of said road bounding said Lot 3 on the East to the Easterly prolongation of the Southerly line of Lot 3. Block 39, of said Subdivision

of the "S" Tract;

23. Westerly along said Easterly prolongation and along the Southerly line of said Lot 3 and its Westerly prolongation to an intersection with the center line of the road bounding Block 33 of said Subdivision of the "S" Tract, on the East:

24. Southerly along the center line of said road bounding said Block 33 on the Fast to a point in a line drawn parallel with and 354.10 feet Southerly at right angles from the Northerly line of Lot 2, Block 39 of said Subdivision of the "S" Tract;

distant thereon 789.08 feet Westerly from the intersection of said parallel line with the Easterly line of said Lot 2:

26. Northerly at right angles to said parallel line, 35.00 feet to a point;

105.27 feet to a point;

28. Southerly at right angles to said parallel line, 35.00 feet to a point on said parallel line:

29. Easterly along said parallel line to a point distant thereon 411.00 feet Westerly from the intersection with the Easterly line of said Lot 2:

30. Southerly, parallel to the Easterly line of said Lot 2, to a point in the Southerly line of said Lot 2 and distant thereon 411.00 feet Westerly from the Southeast corner thereof:

31. Easterly along the Southerly line of said Lot 2 to the Northeast corner of Lot 1 of said Block 39;

32. Southerly along the Easterly line of said Lot I to the Southeast corner thereof;

33. Southerly in a direct line to the Northeasterly corner of Block 36 of said Subdivision of the "S" Tract:

34. Southeasterly and Southerly along the Easterly line of said Block 36 to the Northerly right of way line of aforesaid San Diego Flume Co.:

34A.Southeasterly along said Northerly right of way line of the San Diego Flume Co. to an intersection with the Westerly boundary of Lot 2 of Block 38 of aforementioned Subdivision of the "S" Tract;

35. North 14°20' West along said Westerly boundary to the most Westerly corner of said Lot 2:

35A.North 34°35' East 258.8 feet;

36. South 86" 10" East 343.8 feet; 37. North 12: 7' West 227.2 feet;

38. North 63°10' East 122.3 feet:

39. North 77'36' East 252.1 feet: 40. South 81 58 East 124.1 leet;

41. South 9°23' West 171.8 leet;

42. South 66 " East 376 8 Ires

43.North 47 11' East 163.8 feet 44. South 40'57' East 123.8 feet:

45. South 8 48' West 382.0 feet; 46. South 32 06' East 23-48 feet

47. South 17 48' West 235.2 feet, 48. South 55:41' West 139.0 feet:

49. South 28 19' West 208 feet more or less to an intersection with the center line of that certain County road shown on the Map of Road Survey No. 435 filed in the office of

the County Surveyor of said County; 50. Southwesterly along said center line to an intersection with the Northeasterly Jose of that certain tract of land conveyed to C. O. Nichols by dead recorded in Book 1109.

Page 202, of Deeds, Records of said Counter 51. Southeasterly along the Northeasterly line of land so conveyed to the most Easterly corner thereof:

51A. North 62 02' East (record North 66 03' East) to the Northeasterly line of Block 36 of said Subdivision of the "S" Tract;

52. Southeasterly along said Northeasterly line of Block 36 and the Southeasterly prolongation thereof to its intersection with the center line of the road lying between Blocks 35 and 36 as shown on said Map of the Subdivisions of the "S" Tract:

53. Southwesterly along the center line of said road to the center line of the road bounding

Block 34 on the North;

54. Southeasterly along the center line of said road to the Easterly prolongation of the Southerly line of Lot 4 of Block 34.

53. Southwesterly along the said Easterly prolongation and along the Southerly line of said Lot 4 to the Easterly line of the Cuyamaca Water Company's Flume right of

56. Southeasterly and Southwesterly along said Easterly line of the Cuyamaca Water Company's Flume right of way to an intersection with the Northerly line of Lot 1 of Block 34 of said Subdivision of the "S"

57. Northeasterly along said Northerly line of said Lot 1 to the most Northerly corner thereof;

58. Southerly along the Easterly line of said Lot I to an intersection with the Southeasterly line of aforesaid Subdivision of the "S" Tract;

59. Northeasterly along said Southeasterly line of said Subdivision of the "S" Tract to an intersection with the Easterly line of the El Cajon Valley Homelands as shown on Map thereof No. 1177, Records of said County;

60. Southerly along the Easterly line of said El Cajon Valley Homelands to a point from whence the Southwest corner of the Northeast Quarter of the Southeast Quarter of Section 8, Township 16 South, Range 1 East, S. B. B. M., bears South 1'22' West, 891 feet:

61. South 89°55' East, 126.59 feet; 62. South 36'58' Fast, 127.50 feet:

63. North 73°46' Fast, 149.50 feet; 64. South 62° 46° East, 76 feet;

65. North 76 '30' East, 169 feet 66. North 45 50' East, 246.7 feet,

C7. North 77 26' East, 506 feet

68 South 62 48 East, 97 feet; 69. South 88 '38' East, 396 feet;

70. South 66°0' East, 87 feet; South, 32 59' East, 263.71 feet;

72. South, 1 22' West, 134.80 feet; 73. North. 89 55' West. 906.58 feet

74. South, 1-22' West 630.00 feet;

75. North 89 55 West, 1,050 feet to the East line of the aforesaid El Cajon Valley Homelands, according to said Map No. 1177;

76. Southerly along said East line to an intersection with the Northerly line of the Southerly 350 feet of the Southeast Quarter of the Southeast Ouarter of Section 8, Township It South, Range 1 East, S. B. B. M:

77. Usterly along said Northerly line to the East line of said Section 8;

78. Southerly along said East line of Section 8 to its intersection with the Northerly line of the Southerly 218 feet of the Southwest Quarter of Fractional Section 9, Township 16 South, Range 1 East, S. B. B. M., said intersection being an angle point in the boundary line of Otay Municipal Water District:

Thence leaving the boundary of Helix Irrigation District and continuing along the boundary of Otay Municipal Water District and the San Diego County Water Authority

the following courses:

79. Easterly along said Northerly line of the Southerly 218 feet of said Fractional Section 9, to the center line of Road Survey No. 675, as shown on Sheet 4 of 4 sheets, filed in Book 3. Page 314 of Miscellaneous Maps in the office of said Recorder:

80. Southwesterly along said center line of Road Survey No. 675 to the South line of said

Fractional Section 9;

81. Thence leaving the boundary of said San Diego County Water Authority and the Otay Municipal Water District, Easterly along the South line of said Fractional Section 9 to the West line of Section 15, Township 16 South, Range 1 East, S. B.

Thence Southerly along said West line of Section 15, to that certain line shown on Miscellaneous Map No. 318, filed in the office of the Recorder of San Diego County. as the adjudicated line between the Northwest Ouarter of Southwest Quarter and the Southwest Quarter of Northwest Quarter of said Section 15, as per Superior Court Case No. 13522:

83. Thence South 89°58'04" East along said adjudicated line 133-1.01 feet;

84. Thence South 0°59'51" East 102.15 feet to the South line of said Northwest Quarter

of Section 15; Thence South 85°35'45" East along said South line 1414.80 feet to the North and

South centerline of said section 15; 86. Thence North, along said North-South center line of Section 15 to the East-West

center line of the North half of said Section 15; 87. Thence Easterly along said East-West center

line of the North half of Section 15 and along the East-West center line of the North half of Section 14, Township 16 South, Range 1 East, S. B. B. M., to the North-South center line of said Section 14;

88. Thence Southerly along said North-South centerline of said Section 14, to the East-West center line of said Section 14;

89. Thence Easterly along said East-West center line of said Section 14, to the West line of the Northeast Quarter of the Southeast Quarter of said Section 14;

90. Thence Southerly along said West line of the Northeast Quarter of the Southeast Quarter of Section 14 to the South line of said Northeast Quarter of the Southeast Quarter of Section 14:

91. Thence Easterly along said South line of the Northeast Quarter of Southeast Quarter of Section 14, to the East line of said Section 14

92. Thence Northerly along said East line of Section 14, to the Southerly line of Section 12. Township 16 South, Range 1 East, S. B. B. M.

93. Thence Easterly, along said Southerly line of Section 12 to the Range line between Range 1 East and Range 2 East S. B. B. M .:

94. Thence Southerly along said Range line to the South line of Lot 2 of Section 18 Township 16 South, Range 2 East, S. B. B. M.; as shown on Township Plat 16 South Range 2 East S. B. B. M., dated September 4 1880, on file in the U. S. Surveyor General's Office, San Francisco, California

Thence Easterly along said South line of Lot 2, being also the South line of the Northwest Quarter of said Section 18 to the North-South center line of said Section

96. Thence South, along said North-South center line of Section 18. to the South line of the North half of the Southeast Quarter ol Section 18;

97. Thence Easterly, along said South line of the North half of the Southeast Quarter of Section 18, to the East line of said Section

98. Thence North, along said East line of Section 18, to the South line of the Northwest Quarter of the Northwest Quarter of Section 17, Township 16 South, Range 2 East, S. B. B. M .;

99. Thence Easterly, along said South line of the Northwest Quarter of the Northwest Quarter of Section 17, to the East line of said Northwest Quarter of the Northwest Quarter of Section 17:

100. Thence North, along said East line of the Northwest Quarter of the Northwest Quarter of Section 17 to the North line of said

101. Thence Westerly, along said North line of said Section 17 and along the North line of aforesaid Section 18, to the North-South center line of Section 7. Township 16. South, Range 2 East, S. B. B. M.:

102. Thence North along said North-South center line of section 7 to the South line of section 6, as shown on said Township plat 16 South, Range 2 East S B. B. M.;

103. Thence Easterly, along the Southerly lines of Sections 6: 5. :4 and 3, Township 16 South, Range 2 East, S. B. B. M. to the North-South center line of said Section 3;

104. Thence North, along said North-South

center line of Section 3, to the East-West center line of said Section 3;

105. Thence Easterly, along said East-West center line of said Section 3, to the Westerly line of Section 2, Township 16 South, Range 2 East, S. B. B. M.;

106. Thence Southerly, along said Westerly line of Section 2, to the Southerly line of the North half of the Southwest Quarter of said Section 2;

107. Thence Easterly, along said Southerly line of the North half of the Southwest Quarter of Section 2, to the North-South center line of said Section 2;

108. Thence Northerly, along said North-South center line of Section 2, to the Southerly line of Lot 2 of said Section 2, as shown on aforesaid Township Plat 16 South Range 2 East, S. B. B. M.;

109. Thence Easterly, along said Southerly lineof Lot 2 and along the Southerly line of

Lot 1 of said Section 2, to the Easterly line of said Section 2;

110 Thence Northerly, along said Easterly line of Section, 2, to the Township line between Township 15 South and Township 16 South. Range 2 East, S. B. B. M.;

111. Thence along said Township line to the Easterly line of Section 35, Township 15 South, Range 2 East, S B. B. M.; as shown on Township Plat 15 South, Range 2 East, dated December 12.1881 on file in the U. S. Surveyor General's office. Son Francisco California;

112. Thence Northerly, along said Easterly line of Section 35, to the Southerly line of the Northwest Quarter of the Northwest Quarter of Section 36, Township 15 South, Range 2 East, S. B. B. M.:

113. Thence Easterly, along said Southerly line of the Northwest Quarter of the Northwest Quarter of said Section 36 to the Easterly line of said Northwest Quarter of the Northwest Quarter of Section 36;

114 Thence Northerly along said Easterly line of the Northwest Quarter of the Northwest Quarter of Section 36 and continuing Northerly along the Easterly line of the West half of the Southwest Quarter of Section 25, Township 15 South, Range 2 East, S. B. B. M. to the East-West center line of said Section 25;

115. Thence Westerly along said East-West center line of Section 25, to the Easterly line of Section 26, Township 15 South, Range 2 East S. B. B. M.:

116. Thence Northerly, along said Easterly line of Section 26 and continuing Northerly along the Easterly line of Section 23, Township 15 South, Range 2 East, S B. B. M., to the Northerly line of the South half of Section 23;

117. Thence Westerly along said Northerly line of the South half of Section 23, to the Easterly line of Section 22. Township 15 South, Range 2 East, S. B. B. M.;

118. Thence Northerly, along said Easterly line of Section 22, to the Northerly line of said Section 22;

119. Thence Westerly, along said Northerly line of Section 22, to the Easterly line of the West half of the Southeast Quarter of Section 15. Township 15 South, Range 2 East S. B. B. M.

Thence Northerly along said Easterly line of the West half of the Southeast Quarter of Section 15, and along the Easterly line of the Southwest Quarter of the Northeast Quarter of Section 15 to the North line of the Southwest Quarter of the Northeast Quarter of Section 15:

121. Thence Westerly, along said North line of the Southwest Quarter of the Northeast Quarter of Section 15, and continuing along the North line of the Southeast Quarter of the Northwest Quarter of Sec-

tion 15, to the West line of the Southeas Quarter of the Northwest Quarter of Section 15;

122 Thence Southerly, along said West line or the Southeast Quarter of the Northwest Quarter of Section 15, to the East-West center line of Section 15;

123. Thence Westerly along said East-West center line of Section 15, and continuing along the East-West center line of

Section 16. Township to South range 4 East, S. B. B. M. to the Westerly line of said Section 16:

124. Thence Southerly, along said Westerly line of Section 16, to the Northerly line of Section 20 Township 15 South, Range 2 East: S. B. B. M.;

125: Thence Westerly, along the Northerly line of Section 20, to the Easterly line of the Northeast Quarter of the Northwest Quarter of Section 20, Township 15 South, Range 2 East, S B. B. M.;

126. Thence Southerly, along said Easterly line of the Northeast Quarter of the Northwest Quarter of Section 20, to the Southerly line of said Northeast Quarter of the Northwest Quarter of Section 20.

127. There Westerly along said Southerly line of the Northeast Quarter of the Northwest Quarter of Section 20, to the Westerly line of said Northeast Quarter of the Northwest Quarter of Section 20:

128. Thence Northerly along said Westerly line of the Northeast Quarter of the Northwest Quarter of Section 20, to the Southerly line of Section 17, Township 15 South, Range 2 East, S. B. B. M.;

129. Thence Westerly, along said Southerly line of Section 17, to the Easterly line of Section 19. Township 15. South, Range 2 East, S B. B. M .;

130. Thence Southerly, along said Easterly line of Section 19, to the Easterly prolongation of the Southerly line of Lot 1 of said Section 19:

131. Thence Westerly, along said Easterly prolongation and along said Southerly line of Lot I to the Westerly line of Section 19, Township 15 South, Range 2 East, S. B. R M

132. Thence Southerly, along said Westerly line of Section 19, to Corner No. 12 of Rancho El Caion, as shown on Record of Survey May No. 3010 filed March 2, 1953, in the office of the Recorder of said County, said corner No.12 being also the most Easterly corner of the boundary of the first parcel of land conveyed to Ed Fletcher Co. by Deel dated March 19, 1942, filed in Book 1466, Pages 288 and 289 in the Official Records of said County;

Thence along said boundary of the first parcol of land conveyed to Ed Fletcher Co., e the following courses:

133. South 48 07 West along the Southeasterly

line of said Rancho El Cajon as shown on said Record of Survey Man No. 3010, to the most Southerly line of said first parcel:

134. Leaving said Rancho El Cajon boundary South 86°55'50" West along said most Southerly line to the Southwest corner of aid first parcel:

135. North 12,39,11" West 1,320,00 feet to the Northwest corner of said first parcel, said corner being also a point on the Southerly line of the last parcel of land conveyed to Ed. Fletcher Co. by aforesaid Deed dated Merch 19, 1942 filed in Book 1466, Pages 288 and 289 in Official Records of said County;

136. Thence leaving said lirst parcel South 86° 55'50" West 944.35 feet along said Southerly line of said last parcel to the Westerly line thereof:

137. Thence North 1° 00' West along said Westerly line to a point on a curve having a

radius of 200,000 feet, which is along the Southerly line of a 1.9 acre parcel as shown on the Record of Survey Map No. 2304 filed October 10 1949 in the Office of the Recorder of said County;

Thence leaving said bounders of land conveyed to Ed Fletcher Co. and proceeding along the Southerly line of said 1.9 acre parcel shown on Record of Survey Map No.

2304, the following courses:

138. Southwesterly along the arc of said curve through a central angle 9° 15'03" a distance of 40.36 feet to a tangent point on said

139. South. 58°57'05" West. 204.52 feet to the most Southerly corner of said 1.9 acre parcel as shown on said Record of Survey:

Thence leaving said 1.9 acre parcel Westerly along an arc of a curve through a central angle of 58°46'50" a distance of 102.59 feet, to the most Easterly corner of a 1.0 acre parcel as shown on aforesaid Record of Survey Map No. 2304;

141. Thence South, 21°28'25" West, 195.78 feet along the Easterly line of said 1.0 acre, parcel to the Southerly line of said parcel,

142. Thence South, 80°46'10" West, 95.96 feet along said Southerly line of the 1.0 acre parcel to the Westerly line of said 1.0 acre parcel;

143. Thence North, 18°02'50" West, 275.18 feet along said Westerly line to the Southerly boundary of the 1.22 acre parcel as shown on the Record of Survey Map No. 1707, filed January 21, 1948, in the Office of the County Recorder of said County;

144. Thence leaving said 1.0 acre parcel South, 71°57'10" West, 172.07 feet along said Southerly boundary of the 1.22 acre parcel to an intersection with the Easterly line of 1.0 acre parcel as shown on said Record of Survey Map No. 1707;

145. Thence South, 18°02'50" East, 248.42 feet along said Easterly line of the 1.0 acre parcel to the Southerly line of said 1.0 acre parcel, as shown on said Record of Survey No. 1707;

146. Thence South, 80°46'10" West, 185.49 feet along said Southerly line to the most Westerly line of said 1.0 acre parcel;

147. Thence North, 26°42'10" West, 195.51 feet along said Westerly line of the 1.0 acre parcel to the Southerly line of the aforementioned 1.22 acre parcel as shown on the Record of Survey Map No. 1707;

148. Thence leaving the boundary of said 1.0 acre parcel South, 63°17'50" West, 30 feet more or less, along said Southerly line of the 1.22 acre parcel to the most Southwesterly corner of said parcel, being also the most Easterly corner of a 1.10 acre parcel as shown on said Record of Survey-Map No. 1707;

Thence along the boundary of said 1.10 acre parcel the following courses as shown on said Record of Survey Map No. 1707;

149. South 63°17'50" West, 12.71 feet to the beginning of a tangent curve having a radius of 200 feet:

150. Southwesterly along the arc of said curve through a central angle of 22° 04'30" a distance of 77.06 feet to a point on tangent;

151. South,41 13'20" West, 77.74 feet; 152. North, 52° 16'20" West, 291.48 feet, to the

Northerly line of said 1.10 acre parcel; 153. North, 69°53'50" East, 51.67 feet along said Northerly line to the beginning of a tangent curve to the right having a radius of 500 feet;

154. Easterly along the arc of said curve through a central angle of 9°01'40" a distance of

155. North, 78°55'30" East, 8.69 feet to the most Southerly corner of Record of Survey Map No. 1203 filed October 10, 1945, in the

Office of the Recorder of said County, 156. Thence leaving said boundary of the 1.10 acme parcel as shown on said Record of Survey Map No. 1707 North, 2°54' West a distance of 50.21 feet to the Southerly line of the Wahl Tract as shown on said Record of Survey Map No. 1203;

157. Thence South, 78°55'30" West, 25.26 feet to the Southerly terminus of that certain line shown as having a bearing and distance of North 2° 45' West 393.34 feet on said Record of Survey Map No. 1203, being also the Scutheasterly corner of a 7.00 acre parcel shown on Record of Survey Map No. 1757 filed March 18, 1948, in the Office of the County Recorder of said County;

158. Thence South, 78°55'30" West, 598.50 feet along the Southerly boundary of said 7.00 acre parcel shown on Record of Survey Map No. 1757 to an angle point, said angle

point being also an angle point in the Southerly line of a parcel of land conveyed to H. Wahl by Deed dated October 14, 1909 on file in Deed Book 481, Page 68; Thence along said Southerly line of the land so conveyed to H. Wahl, the following courses:

159. South, 68°00' West, 400 feet;

160. South, 24°00' West, 200 feet;

161. South, 71°40' West, 1,022 feet;

162. South, 82°30' West, 635 feet; 163. South, 77°00' West, 1,115 feet;

164. North, 89°30' West, 882.8 feet to an intersection with the Easterly line of that certain tract marked "W. E. Flynn" on said Map of Subdivision "S" Tract, Rancho El Cajon;

165. Thence leaving said Southerly line of the land so conveyed to H. Wahl Southerly along said Easterly line to the Southerly line of said "W. E. Flynn" Tract;

166. Thence South 89°52' West along said Southerly line to the most Easterly corner of a parcel of land conveyed to Ed Fletcher by Deed dated January 24, 1919, on file in Deed Book No. 777, Page 11, in the Office of the County Recorder of said County

167 Thence South, 29°56' West, 290.20 feet along the Southeasterly line of said parcel so conveyed to Ed Fletcher to the Southerly prolongation of the Westerly line of aforesaid "W. E. Flynn" Tract;

168. Thence Southerly along said Southerly prolongation of the Westerly line of "W. E. Flynn" Tract to the most Southerly line of a parcel of land conveyed to the Grossmont Park Company by deed dated October 28,1929 on file in Book No. 1690. Page 420 of the Deeds Records of said County;

169. Thence South, 84'38' West. 1,530 feet more or less, along said Southerly line of the parcel so conveyed to Grossmont Park Company to a point on the Easterly boundary of Los Coches Subdivision #2,

as shown on Map No. 1582 filed June 2. 1913 in the Office of the County Recorder of said County;

170. Thence South, 27°45' East along said. Fasterly boundary to the Southerly line of said Los Coches Subdivision #2; Thence proceeding along said Southerly line of Los Coches Subdivision #2, the following courses as shown on said Map No. 1582:

171. South, 50°36' West, 322.3 feet; 172, North, 87°11' West, 1.447.9 feet;

173, South, 76°59' West, 812.6 feet;

174. South, 69'54' West, 392.1 feet; 175. South 53°54' West 177.1 feet; 176. South, 44°52' West, 345 feet;

177. South, 47 03' West, 400 feet to an intersection with the Northeasterly line of land conveyed to Walter J. Davis by deed dated August 3, 1912 and recorded in Book 565 Page 363 of Deeds Records of said County.

178. Thence leaving the Southerly line of said Los Coches Subdivision #2, Southeasterly along said Northeasterly line of land so. conveyed to Walter J. Davis to the most Easterly corner thereof, said corner being also the Northeasterly corner of Parcel 1 of land conveyed to Howard W. Porfiris and Cardwell D. Porfiris by deed dated July 9, 1954 recorded in Book 5304, Page 209 of the Official Records of San Diego County;

179. Thence South 42 25'15" East, 653.80 feet along the Easterly line of land so conveyed to Howard W. Porfiris and Cardwell D. Porfiris to the most Easterly corner of said parcel I of said conveyance, said most Easterly corner being also the most North easterly corner of a parcel of land conveyed to Hills, Arthur Clarke and Dora A. by

deed dated January 23, 1941, recorded in Book 1140, Page 62 of the Official Records of said county;

180. Thence South, 27°57' East, along the Easterly line of said parcel of land conveyed to Hills, to the Southeasterly corner thereof, said Southeasterly corner being also . the Northeasterly corner of a parcel of land conveyed to Lawrence, Fred and Nellie, by Deed dated April 28, 1944, recorded in Book 1722, Page 144 of the Official Records of said County:

181. Thence continuing South, 27°57' East, along the Easterly line of said parcel of land conveyed to Lawrence, to the Southeast corner thereof;

182. Thence continuing South, 27°57' East, to an angle point in the Northerly boundary of Record of Survey No. 1333, filed August 29, 1946 in the Office of the County Recorder of said County:

Thence proceeding along the Northeasterly boundary of said Record of Survey No. 1333 the following courses:

83. North, 73'36'20" East, 244.75 feet; 184. South, 47 18"30" Fast, 353.00 feet;

185. South 63°20'20" East, 538.76 feet to the most Northerly corner of the boundary of Record of Survey No. 1335 filed August 29, 1946 in the Office of the County Recorder of said County;

Thence proceeding along the boundary of said Record of Survey No. 1335, the following courses;

186. South, 62°42' East 455.35 feet;

187. South, 87°16'40" East, 902.03 feet to the

Easterly line thereof;

188. South, 21°47' West, 706.13 feet along said Easterly line to the most Southeasterly corner of said Record of Survey Map No. 1335;

189. Thence leaving said boundary of Record of Survey No. 1335, South 21 °47' West, along the Southerly prolongation of said Easterly fine to an intersection with the Southerly line of a parcel of land described as an exception to a deed conveying land to Owen Wister, filed in Book 574, Page 17 of Deeds Records of San Diego County, said exception to the deed being described as follows:

"Also excepting from said Lots Forty-eight (48) and Forty-nine (49) those portions

thereof described as follows:

Commencing at a point on the Southerly line of the El Monte Rancho, according to Map thereof No. 1146 filed in the Office of the County Recorder of said San Diego County August 26th, 1908, and on a line between Stations 22 and 23 of said Rancho, which is distant South 59'09' West 98.5 feet 'from Station No. 23 of said Rancho; thence South 21 '26' East 1623.45 feet; thence South 27°57' East 1795.3 feet; thence South 66°57' East 2275.6 feet; thence South 69°57' East 507.1 feet; thence South 77°57' East 843.6 feet; thence South 0°52' West 301.3 feet; thence South 80°33' West 3758.0 feet: thence North 64°58' West 3929.4 feet: thence North 43° 30' West 1460 feet; thence North 29° 10° West 95.2 feet to the Southerly line of the right of way of the San Diego Flume Company, as the same is now located; thence following said Southerly right of way line of said Flume Company in an Easterly and Northerly direction to its intersection with the Southerly line of said El Monte Rancho from whence Station No. 18 of said Rancho bears North 73°50' East 23.5 feet; thence North 73°50' East 23.5 feet to Station No. 18 of said Rancho; thence along the Southerly line of said Rancho South 85°32' East 490 feet to Station No. 19; thence North 79'11' East 450.2 feet to Station No. 20; thence North 63°34' East 325 feet to Station No. 21;

more or less to point of commencement." 190. Thence South, 80°33' West along said Southerly line to its first intersection with the boundary of a 4.00 acre parcel shown on Record of Survey Map No. 1510, filed June 5 1947 in the Office of the County

thence North 32°09' East 430 feet to Station

No. 22; thence North 59°09' East 547.5 feet

Recorder of said County;

Thence proceeding along the boundary of said 4.00 acre parcel the following courses: 191. Southerly to the Southeasterly corner thereof;

192. South 89 53' West, 456.78 feet, to the South-

westerly corner thereof;

193. North, 0 07 West, to an intersection with the Southerly boundary of the aforementionied exception to the land so conveyed to Wister; Thence leaving said boundary of said 4.00

acre parcel shown on Record of Survey No. 1510 and proceeding along the Southerly line of said exception to the land so conveyed to

Wister, the following courses: 194. South 80 33 West to the most Southerly corner of said Wister exception;

195. North, 64 58' West, 3,929.4 feet;

196. North, 43°30' West, 1,460 feet;

197. North 29 10' West, 95.2 feet to the most Westerly corner thereof:

198. Thence leaving the boundary of said exception of the land so conveyed to Wister, North 29 10' West, to an intersection with the Northerly and Westerly line of the San Diego Flume Company right of way as shown on said Map of the Subdivision of "S" Tract of Rancho El Cajon, said intersection being a point on the boundary of the Helix Irrigation District and the San Diego County Water Authority;

199. Then Southwesterly along said boundary of the Helix Irrigation District and the San Diego County Water Authority, being also along said Northerly and Westerly line of the San Diego Flume Company right of way

to the point of beginning.

Excepting from the above territory all the property contained within the boundaries described as follows:

FXCEPTION, NO. 1 - TO PARCEL 1

The Crest Public Utility District territory. as included in the boundaries of the La Mesa Lemon Grove and Spring Valley Irrigation District (now Helix Irrigation District) on August 3, 1948, and annexed to the San Diego County Water Authority and The Metropolitan Water District of Southern California on November 19, 1948, described as follows:

All that portion of Sections three (3) and ten (10) Township Sixteen (16) South, Range (1) East. San Bernardino Base and Meridian, in the County of San Diego. State of California, according, to United States Government Survey, more particularly described as follows:

1. Beginning at the Southwest corner of the Southeast Quarter of Northwest Quarter of said Section 3: thence Northerly along the West line of said Southeast Quarter of Northwest Quarter to the Northwest corner thereof;

2. Thence Easterly along the North line of said Southeast Quarter of Northwest Quarter and along the North line of the Southwest Quarter of Northeast Quarter of said Section 3 to the Southwest corner of the East half of Northwest Quarter of Northeast Quarter of said Section 3;

3. Thence Northerly, along the West line of said East half to the Northwest corner of said East Half of Northwest Quarter of Northeast Quarter;

-t. Thence Easterly along the North line of said East Half of Northwest Quarter of Northeast Quarter to the Northeast corner thereof;

5. Thence Easterly along the North line of the Northeast Quarter of Northeast Quarter of Section 3, a distance of 512.00 feet;

6. Thence Southerly and parallel with the West line of said Northeast Quarter of Northeast Quarter to an intersection with the North line of the Southeast Quarter of Northeast Quarter of said Section 3:

7. Thence Easterly, along said North line to the Northeast corner of said Southeast Quarter of Northeast Quarter;

8. Thence Southerly, along the East line of said Southeast Quarter of Northeast Quarter to the Southeast corner thereof;

9. Thence Southerly along the East line of the

THE ALPINE SUN

Normeast Quarter of Southeast Quarter of said Section 3 to the Southeast corner of the North Half of said Northeast Quarter of Southeast Quarter;

10 Thence Westerly along the South line of said North Half of Northeast Quarter of Southeast Quarter to the West line of said Northeast Quarter of Southeast Quarter;

- 11. Thence Southerly, along the West line of said Northeast Ouarter of Southeast Ouarter. along the West line of the Southeast Quarter of Southeast Quarter of said Section 3 and along the West line of the Northeast Quarter of Northeast Quarter of said Section 10 to the Southeast corner of the Northwest Quarter of Northeast Quarter of said Section
- 12. Thence Westerly, along the South line of said Northwest Quarter of Northeast Quarter of Section 10, to the Southwest corner of said Northwest Quarter of Northeast Quarter of Section 10:

13. Thence Northerly, along the West line of said Northwest Quarter of Northeast Quarter of Section 10, to the Southeast corner of the Southeast Quarter of Southwest Quarter of said Section 3:

14. Thence Westerly, along the South line of said Southeast Quarter of Southwest Quarter of Section 3, and along the South line of the Southwest Quarter of Southwest Quarter of said Section 3, to the Southwest corner of said Southwest Quarter of Southwest Quarter of Section 3;

15. Thence Northerly along the West line of soid Southwest Quarter of Southwest Quarter of Section 3, a distance of 330.07 feet;

- 16. Thence Easterly and parallel with the South line of said Section 3 to an intersection with the West line of the Southeast Quarter of Southwest Quarter of said Section
- 17. Thence Northerly, along the West line of said Southeast Quarter of Southwest Quarter of said Section 3 and along the West line of the Northeast Quarter of Southwest Quarter of said Section 3, to the Southwest corner of aforesaid Southeast Quarter of Northwest Quarter of said Section 3, and the point of beginning.

PARCEL 2

All that unincorporated territory situated in the County of San Diego. State of California, and the boundaries thereof are particularly described as

Beginning at the Northeast corner of Lot 210 of El Cajon Valley Co's, lands as shown on Map No. 289 on file in the office of the Recorder of San Diego County, said corner being also an angle point designated Post C-4 on plat of Rancho El Caion, filed in Book I, Page 303 of Patents, in the office of the Recorder of said County, said corner also being an angle point in the boundary of the Rio San Diego Municipal Water District, organized and incorporated as a municipal water district on the 23rd day of November 1955, and being also the Southwesterly corner of Section 31, Township 14 South, Renge I East, S. B. B. M., as shown on said Township Map dated 1881 on file in the U S. Surveyor General's Office, San Francisco, California and heir also the Northwesterly corner of Fractional

Section 6 Township 15 South, Range 1 East, S. B. B. M. as shown on said Township Map dated May 20, 1881, on file in the U. S. Surveyor General's Office, San Francisco, California;

I. Thence leaving said angle point on the boundary of Rio San Diego Municipal Water District, Easterly along the Northerly line of said Practional Section 6, being also the Southerly line of said Section 31 to the East line of Lot 4 of said Section 31:

2. Thence Northerly along said East line of Lot 4 and continuing Northerly along the East line of Lot 3 of said Section 31 to the East and West centerline of said Section 31, as said East and West centerline is shown on Record of Survey Map No. 3677 filed in the office of the Recorder of San Diego County.

3. Thence Easterly along said East and West centerline of Section 31 to the West line of Section 32, Township 14 South Range I East, S. B. B. M., as said Section 32 is shown on licensed Surveyor's Map No. 412, filed in the office of the Recorder of said San Diego County:

4. Thence Southerly along said West line of Section 32 to the East and West centerline of the South Half of said Section 32;

5. Thence Easterly along said East and West centerline of the South Half of said Section 32 to the Easterly line thereof:

6. Thence Southerly along said Easterly line to the Southeasterly corner of said Section 32 being also the Northwesterly corner of Fractional Section 4, Township 15 South, Range 1 East, S. B. B. M.;

7. Thence Easterly along the Northerly line of said Fractional Section 4, to an intersection with the center line of a county road, 60 feet wide as shown on Road Survey No. 826, on file in the office of the County Recorder of San Diego County as Miscellaneous Map No. 354.

8. Thence Southwesterly along said center line of Road Survey No. 826, following all of its various courses to the Northerly line of said Rancho El Cajon, being also a point in the boundary of said Rio San Diego Municipal Water District;

9. Thence Southwesterly along said boundary of the Rio San Diego Municipal Water District, being also along said Northerly line of Rancho El Cajon to an angle point designated Post C-3 on said plat of the Rancho El Cajon, said angle point being also the most Easterly corner of Lot 157 of said El Caion Valley Co's, Lands, also being an angle point in the boundary of said Rio San Diego Municipal Water District,

10. Thence Northwesterly along said boundary line of Rancho El Cajon, being also along the Easterly line of said El Cajon Valley Co's, Lands, and being also along the boundary of said Rio San Diego Municipal Water District to the point of beginning.

The boundaries of Otay Municipal Water District. Helix Irrigation District, Rio San Diego Municipal Water District and the San Diego County Water Authority referred to herein, are such boundaries as the same existed at 12:00 o'clock on March 1. 1960, unless otherwise indicated.

CONTINUED

Section 3. That the Board of Directors of Rio San Diego Municipal Water District, subject to the terms and conditions hereinafter set forth in full in this Ordinance, does hereby grant the petition of H.R. BESSE, et al, for annexation of said lands hereinabove described and the concurrent annexation of said lands to San Diego County Water Authority and The Metropolitan Water District of Southern California. Section 4. That the terms and conditions upon which such annexation

may occur are as follows:

(a) That the terms and conditions of said annexation as herein set forth be approved by the majority of the voters voting at a Special Water District Election to be held at the time and place hereinafter set forth; (b) That in the event of such annexation all pipelines, structures, connections and other facilities required for delivery of water in said lands from works, pipelines or other facilities owned or operated by Rio San Diego Municipal Water District,

shall be constructed, provided and installed without cost or expense to Rio San Diego Municipal Water District, and Rio San Diego Municipal Water District shall be under no obligation to provide, construct or maintain such works; (c) That in the event of such annexation:

(1) There shall be levied by Rio San Diego Municipal Water District special taxes upon taxable property within said areas in addition to the taxes elsewhere in the Municipal Water District Act of 1911, as amended, pro-vided and authorized to be levied by Rio San Diego Municipal Water District;
(2) The aggregate amount
to be raised by such special taxes shall

be \$56,926.00;

(3) The number of years prescribed for raising such aggregate

prescribed for raising such aggregate sum shall be five (5) years, commencing with the fiscal year 1961-62;

(4) Substantially equal annual levies will be made for the purposes of raising said sum over the period so prescribed.

(d) That in the event of such annexation and thereafter, a special

annexation and thereafter, a special water rate may be fixed from time to time by the Board of Directors of Rio San Diego Municipal Water District for

the areas so annexed.

(e) That the terms and conditions fixed by the Board of Directors of San Diego County Water Authority upon which such annexation may occur to said which such annexation may occur to Said San Diego County Water Authority, as set forth in said Resolution No. 620 adopted by the Board of Directors of said San Diego County Water Authority on August 18, 1960, be fully and completely complied with; that the terms and conditions of fixed and octablished by the ditions so fixed and established by the Board of Directors of said San Diego County Water Authority are in substance as follows:

1. That said territory shall be annexed to the Rio San Diego Municipal Water District and to The Metropolitan Water District and to The Metropolitan Water District of Southern California concurrently with its annexation to the San Diego County Water Authority, and that such annexation shall be completed and all necessary certificates, affidavits, statements and maps required to be filed by or on behalf of the Rio San Diego Municipal Water District to effective such spreaking shall be filed. fectuate such annexation shall be filed in the manner required by law on or before November 1, 1960.
2. That the terms and conditions

fixed by the Board of Directors of The Metropolitan Water District of Southern

California upon which such annexation may occur to said Metropolitan Water District, as hereinabove in this resolution recited and as determined by said Resolution No. 5754 adopted by the Board of Directors of said Metropolitan Water District on August 9, 1960, be fully

and completely complied with.

3. That in the event of such annexation:

a. There shall be levied by said San Diego County Water Authority special taxes upon taxable property within said territory, in addition to the taxes elsewhere in the County Water Authority Act authorized to be levied

by said Authority;
b. The aggregate amount
to be raised by such special taxes shall
be \$57,100.00;
c. The number of years

prescribed for raising such aggregate sum shall be ten years, commencing with the fiscal year 1961-1962; and d. Substantially equal annual levies will be made for the

purpose of raising said sum over the period so prescribed.

4. That in the event of such

annexation all feeder pipe lines, structures, connections and other facilities required for the delivery of water to the said territory from the works owned or operated by the San Diego County Water Authority shall be constructed, provided and installed without structed, provided and installed without cost or expense to the San Diego County Water Authority, which shall be under no obligation to provide, construct, operate or maintain such works.

(f) That the terms and conditions fixed by the Board of Directors of The Metropolitan Water District of Southern California upon which such

of Southern California upon which such annexation may occur to said The Metropolitan Water District of Southern tion No. 5754 adopted by the Board of Directors of said The Metropolitan Water District of Southern California on August 9, 1960, be fully and completely complied with; that the terms and conditions so fixed and established by the Board of Directors of said The Metropolitan Water District of Southern California are in substance as follows:
1. That said area shall be

annexed to the San Diego county Water Authority and to the Rio San Diego Municipal Water District concurrently with the annexation of said territory to The Metropolitan Water District of Southern California, and such amexation shall be completed, and all necessary certificates, statements, maps and other documents required to be filed by or on behalf of said San Diego County Water Authority or by or on behalf of said Rio San Diego Municipal Water Dis-trict to effectuate such annexation shall be filed in the respective offices required by law, on or before December 1, **19**60.

2. That in the event of such annexation:

a. There shall be levied by said Metropolitan Water District special taxes upon taxable property within said area, in addition to the taxes elsewhere in the Metropolitan Water District Act (Stats. 1927, page 694, as amended) authorized to be levied by said Metro-

politan Water pistrict;
b. The aggregate amount
to be raised by such special taxes shall
be \$289,890.00;
c. The number of years

prescribed for raising such aggregate sum shall be thirty years, commencing with the fiscal year 1961-1962;

d. Substantially equal annual levies will be made for the purpose of raising said sum over the period so prescribed.

3. That in the event of such annexation, all feeder pipe lines, structures, connections, and other facilities required for the delivery of water to said territory, from works owned or operated by said Metropolitan Water District, shall be constructed, provided and installed without cost or avenue to Said Metropoliton Water expense to said Metropolitan Water Diego County Water Authority, and may Disrict, and said Metropolitan Water be annexed to and become a part of The District shall be under no obligation Metropolitan Water District of Southern to provide, construct, operate or maintain such works.

Section 5. That there shall be submitted to the qualified voters of the territory proposed to be annexed, as described in Section 2 hereof, at a Special Municipal Water District Election to be held therein, the proposition of annexing said areas to Rio San Diego Municipal Water District and concurrently therewith to San Diego County Water Authority and The Metropolitan Water District of Southern California, subject to the said terms and conditions fixed

to the said terms and conditions fixed by the Board of Directors of Rio San Diego Municipal Water District, the Board of Directors of San Diego County Water Authority and the Board of Directors of The Metropolitan Water District of Southern California.

Section 6. An election is hereby called, ordered and proclaimed to be held on Tuesday, the 27th day of September, 1960, pursuant to the Municipal Water District Act of 1911, as amended, and other laws applicable thereto, for the purpose of submitting to the qualified voters of said Rio San Diego Municipal voters of said Rio San Diego Municipal Water District No. 3 Annexation, the proposition of annexing said areas to Rio San Diego Municipal Water District, Rio San Diego Municipal Water District, to San Diego County Water Authority and The Metropolitan Water District of Southern California, subject to the terms and conditions fixed by the Board of Directors of Rio San Diego Municipal Water District, as fet forth in Section 4 hereof, and subject to the terms and conditions fixed by the Board of Directors of San Diego County Water Authority conditions fixed by the Board of Directors of San Diego County Water Authority as set forth in Section 4 (e) hereof, and also subject to the terms and conditions fixed by the Board of Directors of The Metropolitan Water District of Southern California as set forth in Section 4 (f) hereof.

The ballots to be used in said election called for herein, in addition to such other matters as are required by law, shall contain the following:

to such other matters as are required by law, shall contain the following:

MEASURE SUBMITTED TO VOTE OF VOTERS

(a) Precinct No. 3 shall consist of the following San Diego County General Election Precincts: All of Precincts AP-1A,

Shall the areas called "Rio San Diego Municipal Water District No. 3 Annexation" be annexed to No. 3 Annexation" be annexed to Rio San Diego Municipal Water District and to San Diego County Water Authority and to The Metropolitan Water District of Southern California, subject to the terms and conditions fixed by the Boards of Directors of said Rio San Diego Municipal Water District, said San Diego County Water Authority and said The Metropolitan Water District of Southern California? of Southern California?

YES

NO

Section 7. Notice is hereby given and proclamation is hereby made

to the qualified voters residing within said areas proposed to be annexed of the holding of said Special Municipal Water District Election on Tuesday the 27th day of September, 1960, at 7:00 o'clock A.M.; notice is hereby given and proclamation is hereby made of the terms and conditions as set forth in Section 4 hereof, upon which said areas may be annexed to and become a part-of Rio San Diego Municipal Water District, and may be annexed to and become a part of San be annexed to and become a part of San Diego County Water Authority, and may California.

Section 8.

(a) For the purpose of holding said Special Municipal Water District Election on September 27, 1960, Special Municipal Water District Election Presidents No. 2018.

MAINCIPAL WATER DISTRICT Election Precincts No. 1, No. 2, No. 3, No. 4, and No. 5, are hereby formed.

(b) Precinct No. 1 shall consist of the following San Diego County General Election Precincts: Portions of Precincts CS-1, CS-3, FN-1, FN-2, LV-2, MR-5A and MR-6A.

i. The polling place for said Special Election Precinct No. 1 shall be at the Long-behn residence located at 373 Al Bahr Road, La Cresta, in the County of San Diego. ii. The election officers for

said Special Election Pre-cinct No. 1 shall be as follows:

Inspector: Elizabeth M.

Inspector: Elizate m. Longbehn
Judge: Elsie E. Tye
Clerk: Charles R. Tye
Clerk: Mary J. Bray
(c) Precinct No. 2 shall consist of the following San Diego County
General Election Precincts: All of Pre-

cincts DH-2, DH-3 and DH-5; Portions of Precincts DH-1, DH-4 and HR.

i. The polling place for said Special Election Precinct
No. 2 shall be at the Harbitan Conventive Helbert Conventive Helbert Conventive Helbert Conventive Helbert Conventive Helbert Conventive Helbert Convention Convention

bison Canyon Community Hall

located on Noakes Street,
Harbison Canyon, in the
County of San Diego.

i. The election officers for
said Special Election Precinct No. 2 shall be as follows:

Inspector: Marguerite Hopkins Judge: Dorothy H. Baker Clerk: Hazel Gibb Clerk: Beulah F. Culver

AP-1B, and AP-2; Portion of AP-3.

i. The polling place for said
Special Election Precinct

No. 3 shall be at the Alpine

No. 3 shall be at the Alpine
Youth Center, located on
Highway 80, Alpine, in the
County of San Diego.

ii. The election officers for
said special Election Precinct No. 3 shall be as follows:

Inspector: Paul C. Davis

Judge: Harry A. Colby

Judge: Harry A. Colby

Clerk: Vivian E. Jungnitsch

Clerk: Helen P. Hallett

(e) Precinct No. 4 shall consist

of the following San Diego County General

Election Precincts: Portions of Precincts AP-4 and AP-5.

i. The polling place for said Special Election Precinct No. 4 shall be at the Community Church, Fuller Hall, located on Marshall Road.

Alpine, in the County of San Diego.
ii. The election officers for said Special Election Pre-cinct No. 4 shall be as follows:

> Inspector: Frank J. Doerr Judge: Mava Wilson Clerk: Ruth F. Chynoweth

(f) Precinct No. 5 shall consist of the following San Diego County General Election Precincts: Portion of Precinct Lakeside 10.

 The polling place for said Special Election Precinct No. 5 shall be at the Hamlet Ranch, located on Barona Road, in the County of San Diego.

ii. The election officers for said Special Election Precinct No. 5 shall be as follows:

Inspector: Ernest H. Ham-

Judge: Patricia A. Hamlet Clerk: Louise Hamlet Clerk: Rose M. Castro (g) Rental to be paid for each of the aforementioned polling places, if any, is hereby fixed at \$8.00. All of the persons above named are hereby appointed as such election officers of Special Municipal Water District Precincts designated and commensation is

Section 9. Each of said polling places will be open on the day of said election from the hour of 7:00 o'clock A.M. until the hour of 7:00 o'clock P.M. of said day, when the polls will be closed, except as provided for in Section 5734 of the Election Code of the State of California.

State of California.

Section 10. The Secretary of Rio San Diego Municipal Water District is hereby authorized, directed and instructed to make all arrangements for the holding and conducting of said Special Municipal Water District Election in accordance with the provisions of the Election Code of the State of California, and of the Municipal Water District Act Election Code of the State of California, and of the Municipal Water District Act of 1911, as amended, relating to the holding and conducting of said Special Election, the qualifications of electors, the manner of voting, and the duties of election officers, and said election shall be conducted, the votes received, the votes counted the returns capvassed and the results thereof ascer-President of the Board of Directors tained, determined and declared, all in of Rio San Diego Municipal Water Disthe manner required by the Election Code trict.

of the State of California except as ATTEST: of the State of California except as otherwise provided by the Municipal Water District Act of 1911, as amended, and as to said exceptions, said Municipal Water District Act of 1911, as amended, shall govern the holding of said election. Section 11. The canvass of the returns of said special Water District Election shall be made and conducted by the Board of Directors of Rio San Diego

the Board of Directors of Rio San Diego Municipal Water District at a meeting to be held for that purpose on the 11th day of October, 1960, at the hour of 7:30 o'clock P.M. of said day at the office of the Lakeside Irrigation District, located on the Northeasterly side of Los Coches Road, one and one-half blocks southeasterly of Woodside Avenue in Lakeside Townsite, San Diego County. If it be determined upon the canvassing of the votes cast at such special Muniof the votes cast at such special Municipal Water District Election on the proposition so submitted to the qualified voters of said District that said proposition received the affirmative vote

of a majority of the qualified voters of said Rio San Diego Municipal Water District No. 3 Annexation voting on such proposition at said election, the Board of Directors of Rio San Diego Municipal Water District by and through the President and Secretary thereof shall certify the results of such election on such proposition to the Secretary of State ne results of such election on such proposition to the Secretary or State, to the County Recorder of San Diego County, and to the Board of Directors of San Diego County Water Authority, together with a legal description of the boundaries of the territories to be annexed, accompanied by maps or plats indicating such boundaries, and such certificate shall include a record of the proceedings by which such territory has been annexed to Rio San Diego Municipal Water District, to San Diego County Water Authority and to The Metro-politan Water District of Southern California. The Board of Directors hereby authorizes, instructs and directs its President and its Secretary to do Inspector: Ernest H. Hamlet
Judge: Patricia A. Hamlet
Clerk: Louise Hamlet
Clerk: Rose M. Castro
ental to be paid for each
ental to be paid for each
clored Rose M. Castro
ental to be paid for each
ental tits Secretary to do
and perform all such acts, including
said certification, required by law to
San Diego Municipal Water District to
accomplish such annexation and to record such annexation fully effective for all purposes.

Section 12. A copy of this cincts designated and compensation is published and the Secretary of the Board hereby fixed at \$12.00 for each In- of Directors of Rio San Diego Municipal spector and \$10.00 for each Judge and water District is hereby authorized and each Clerk. Ordinance shall be proper notice of said directed to give such notice by causing a copy of this Ordinance to be published once a week for three successive weeks, the last publication of which shall be not more than four weeks or less than one week prior to the date of said election, in a newspaper of general circulation, printed and published in San Diego County

San Diego County.
Section 13. This Ordinance shall take effect and be in force from

and after its adoption.

ORDERED, ADOPTED AND APPROVED
by the Board of Directors of the Rio on Diego Municipal Water District at a regular meeting held at the office of the Lakeside Irrigation District on the 23rd day of August, 1960, by the following vote, to wit:

AYES: Price, Pumphrey, Rakow-ski, Walker

NOES: None ABSENT: Ribley

Charles C. Price

S/ Jonas w. Pumphrey, Secretary of the Board of Directors of

Rio San Diego Municipal Water District

CERTIFICATE OF PRESIDENT AND SECRETARY

WE HEREBY CERTIFY that the foregoing is a full, true and correct copy of
CEDINANCE NO. 8, adopted by the Board
of Directors of Rio San Diego Municipal
Water District at a regular meeting
held on the 23rd day of August, 1960.

IN WITNESS WHEREOF, we have
set our hands and seal of the Rio San
Diego Municipal Water District this 23rd
day of August, 1960.

day of August, 1960.

Charles C. Price President

(SEAL)

Jonas W. Pumphrey Secretary

ALPINE SUN. 9/2-9 & 16/1960

Son: "Why do dollars have eagles HERE IS ONE OF THREE HUGE MODERN on them?"

Dad: flight."

# Kip's Cafe FINE CHINESE FOOD

Delicious, Oriental, Exotic ORDERS TO GO, ALSO HOME DELIVERY Closed Monday - Free Parking 1058 E. Main, El Cajon, H12-1211

B & R DIAMOND DRILLING CO., OF "They're symbolic of swift EC. THIS ONE BROUGHT IN THE BOSTWICK, HEAD OF B & R AT HIS HC PROPERTY. OPERATING IT ARE (LEFT, ARTHUR BUTTS OF EC. IN CHARGE, AND WDWIN GARNER, OF SANTEE. NOTE STEAM POURING OUT AT LEFT, HUNDREDS OF GALLONS PER MINUTE!

> I REALLY DON'T LIKE TO REPEAT GOSSIP - - BUT THERE'S NOTHING ELSE YOU CAN DO WITH IT.

# ATTENTION!

Alpine and the Mt. Empire

Fast - Courteous - Dependable

# PROPANE GAS

DELIVERY SERVICE for HOME & RANCH

BOTTLE GAS - BULK TANK OR METERED SYSTEM

Ask about our new policy of loaning tanks to qualified customers

Mutual Liquid Gas & Equipment Co. Inc.

7370 Broadway

H06-8466

Lemon Grove

#### PTA HOSTS TEACHERS

Alpine's new PTA board gave a Tuncheon last Thursday to Alpine's teaching staff in the school cafeteria. President Grace Wilcox and her officers served a delicious luncheon. Helping her were Wanda Frey, Mary Wake, Jerry Webb, Frances Caldwell, Shirley Dyer, Leta Judd and Mrs. C.T. Gilley, Mrs. Wilcox also extended a thank you to those who participated but could not be present.

#### FIRE NEAR LOVELAND

Saturday was busy here with two brush fires, a small on on Victoria Dr., and a big one near Lake Loveland. Six bombers flew soda drops into the hot spots, worked over by crews from Viejas Honor Camp. No buildings were hit in the 25acre fire.

Jimmy Gavin is back from the hospital where he had his appendix removed following a. painful attack.

HOBBS-BARANOV

Annual

# WATCH

Exchange Event

During this Event We Will Give A Liberal Trade-In Allowance Toward the Purchase of Any Watch in Our Stock:

HAMILTON, ELGIN BULOVA. WITTENAUER, LONGINES

El Cajon's Family Jeweler Watches Diamonds



GUARANTEED WATCH REPAIRING S & H Green Stamps 115. W. Main El Caion H14-3628

## 24 Hour Service

"We Never Close!"

# Complete SHOP SERVICE

Free Estimates PICKUP & DELIVERY

Free Loan Cars

**Automatic Transmission** SERVICE

Arc & Gas Welding STEAM CLEANING Parts & Accessories

Complete Body Shop

**DOUGLAS** PETROLEUM PRODUCTS

KEROSENE **CLEANING SOLVENTS** WHITE GAS - DIESEL FUELS

TRAILER RENTALS Local & Cross Country All Credit Cards Accepted

YOUR FAVORITE BRAND OF Cigarettes Just 23¢ t

# **MURPHY'S AUTOMOTIVE**

H13-3373 Henry Murphy, Owner E.W. Stephens (Steve), Gen. Mgr 13797 Hwy 80, Johnstown

# AZTEC WATER SERVICE

Pure Spring Water Coolers Loaned - Free Delivery H13-1413 Lakeside

# MIXED DRINKS

SHORT ORDERS CASINO INN

1155 Hwy 80

H15-9581

WE NEED LISTINGS ALPINE BRANCH LA MESA REALTY CO. BILL BROWN, Mgr.

2237 HWY 80

H1 5- 3603

# CARROT

AND OTHER VEGETABLE JUICES B'v Glass or Any Amount to Go

> Mart & Jackie's ALPINE CAFE

OPEN 6 AM TO MIDNIGHT

BREAKFAST SERVED ALL DAY HOME OF ORIGINAL SMOKED SHRIMP

2225 Hwy 80

H15-9596

## Big Funfilm at EC House

One of the most laughingest films ever made is at the EC theatre "When Comedy Was King",



GLORIA SWANSON IN A SCENE FROM ONE OF HER GREAT COMIC HITS. SHE IS TODAY ONE OF THE BEST PRESERVED OF THE OLD GUARD. WATCHES HER HEALTH, EATS ORGANIC FOODS.

featuring all-time greats in the laff business. Topping the show are immortals as Charlie Chaplin, Mabel Normand, Fatty Arbuckle, Buster Keaton, Gloria Swanson, Charlie Chase, and many others in this melange of mirth, which Manager Frank Beres says will be doubly appreciated by those who remember the old silents of the 20's. It is a 20th Century Fox production.

"Character is what a man is when he thinks he is not watched."

# SPECIAL PRICE TILL OCT. 15 OAK FIREPLACE WOOD \$30 per Cord

DELIVERED - 16 & 24 INCH

WOOD KING Wood Yard 1606 E. Broadway Cor. Hwy 80 El Cajon H12-1881



JIM BEAR. LEFT. ASSEMBLY CANDIDATE AND WALTER WENCKE. RIGHT.
OUT FOR REP. BOB WILSON'S SEAT
AT WASHINGTON. PAY VISIT TO School auditorium, presided over

AT WASHINGTON. PAY VISIT IN SCHOOL BUILD TOTAL PROBLEM OF ALPINE'S BOB WILSON (R). CENTER. BY President Grace Wilcox. WHO GREETS THEM ALTHOUGH THEY'RD DEMOS! A DOZEN WERE IN THE CAN. The program will be a community DIDATES' PARTY FOR BREAKFAST AT Sing and meeting faculty and new and old friends.

# NORMAN C. ROBERTS Co.

Member New York Stock Exchange

Brokers and Dealers In Securities of America's Leading Companies

494 N. MAGNOLIA

H12-5557

Complete Boardroom Facilities

East County's Only New York Stock Exchange Member

The Rev. H.E. Hunt and wife Dowdy Quits Board are back in their vacation trailer from a 3-months' trip to Spokane, Portland, Cannon Beach, Ore., and Mt. Hermon, Cal. They live in a big mobilehome at Irvine's Trailer Estates.

Although his term would have run till next year, George A. Dowdy, member of the school board, resigned because of a recent directive from the state

#### ROOKLIDGE MOTOR CLINIC Featurina-

All types of automotive repairs and services on all makes of cars

> USED CARS & TRUCKS 8861 La Mesa Bivd.

MO3-7773

Nite Emerg. HO6-8517

## MALLICOAT NURSING HOME STATE LICENSED

Conscientious Service Balanced Meals Congenial Atmosphere

24-HOUR NURSING SERVICE Reasonable Rates

Depending on Care Required Mr. and Mrs. Lawrence Mallicoat

OWNERS & OPERATORS H15-2771 2733 hwy 80

board, resigned because of a recent directive from the state attorney general's office. He is a sargent in the CHP, is a resident officer here, where he has lived for many years and taken leading parts in civic activities. The opinion is that no state employee can hold an elective office; this one is without pay. He has served a total of 10 years on the board.

In his place the county board approved the appointment of Robert R. Jackson, a forestry foreman at Ramona. He lives at 817 Harbison Canyon Road.

Note- Imperceptably the US is approaching the status of a state controlled nation with here and there little things being controlled by government. We see no reason why a civicminded, stable citizen, as Dowdy, and others, must be deprived of serving on various duties.-CI

A government expert is one who can complicate simplicity.

# Visit Our New Store in Beautiful College Center



QUALITY

CAMERA Photostat Copies While You Wait!

118 E. Main. El Cajon. H12-9897 Also College Grove, JU2-6721

COMPLETE APPAREL SHOPS FOR WOMEN AND MISSES

EVELYN WIGTON'S

APPAREL SHOPS

AND REMEMBER, THERE IS NEVER AN EXTRA CHARGE WHEN YOU SAY "CHARGE IT"

145 SOUTH MAGNOLIA EL CAJON

OPEN MONDAY & FRIDAY NIGHTS

HIckory 4-2177

SMART SHOPS IN EL CAJON . LEMON GROVE . NATIONAL CITY . PACIFIC BEACH

#### WORK KEEPS STEADY

Although Alpine has no mass subdivisions or other building booms, general improvement keeps steady, reports H.A. McKaskle, contractor who carries on carpentry, cement work, rebuilding and so forth.

With the coming of water, which can be in about two years, there will be a definite surge of new building, but in the meantime, many owners of older homes are steadily remodeling and improving.

#### BAPTISTS BUILD TOMORROW

Saturday a crew of artisans will start remodeling the garage at their church, 2530 Hwy 60, one more step in converting the former residence into a full fledged church property. The building will be transformed into a Sunday School room.

For Trailers and Residences

Patios and Commercial

BEAUTIFUL, PERMANENT ALUMINUM AWNINGS

Manufactured By EL CAJON AWNING & MFG CO.

HI2-1648

El Cajon, 845 El Cajon Blvd.

M.H. Smith DRESCRIPTION PHARMACY EL CAJON H14.3135

WE GIVE S & H GREEN STAMPS

The FRUIT BOWL

MOUNTAIN PEACHES Other Fresh Fruits HI5-3329

15.430 Hwy 80 Alpine

# Fred D.

GRADING & EQUIPMENT RENTAL BACKHOF WORK

ROADS DRI VEWAYS BUILDING SITES TRENCHING

H15-2214

ALPINE, CALIF.



Milt Paris

Helpfulness to the bereaved family We relieve you of every responsibility Spare you of every detail

Anticipate every need

Observe every wish

Member San Diego County Independent Funeral Directors Assn.

374 N. MAGNOLIA AVE. HI 4-5195, EL CAJON, CALIF.

#### HAIG C. MERIGAN. D.D.S. DENTIST

OFF. HICKORY 4-2139 RES. HICKORY 4-7619

203 PRESCOTT STREET

EL CAJON, CALIF

# R. R. "Bob" Fulton LICENSED PLUMBER

NEW WORK . REPAIRS P.O. Box 292

H15-2536

# Dental Plates

All Types of Dentistry No Charge for Credit No Money Down No Appointment Needed Low Prices, Fast Service Open Daily Including Saturday 345 W. Main

El Cajon

ALPINE

A double trailer truck with 13 tons of hay were damaged in a spectacular midnight fire on Hwy 80 near Flinn springs Sat-urday. Half the hay was saved. fire was started, forestry officers said, apparently by a cigarette flipped by a passing driver.

# AIRPORT CAFE

AIR-CONDITIONED Mixed Drinks & Cocktails Bring the Family for Our Delicious Sunday Specials. Open 6 am to 9 pm Banquet Room for 150 GILLESPIE FIELD H12-3567

# **Open For Business** MAIN STREET CAR WASH

111 S. First at Main, El Cajon H14-1641

JOHN & HAZEL SCHAFER, OWNERS

DENTIST

HI 2-5546

"In With GRIME . . . Out With SHINE"

OPEN DAILY 8:30 A.M. to 5:00 P.M.

**OPEN SUNDAY** 9:00 A.M. to 1:00 P.M.

SCHOOL STORY from page I

no half-day sessions".
It is believed that many families may still be on vacation as the enrollment for last year's first day was 602. However the percentage of vacancies here, like elsewhere in the county, is up and many families have moved away.

Seventh and eighth grades have been changed to the new school where they now have advantages of the auditorium, stage, band, glee club, and other facilities not at the old building. First and second grades which do not normally take part in band, chorus, student government, group assemblies and so on, will go to the old school, but will be bussed to the cafeteria for lunch.

Assessor Opens Branch

periences.

Burma Missionary Speaks

Because of the state con-

vention at the First Baptist

Church in SD, Oct. 13-15, the church dinner and missionary

meeting of Alpine's church will be held on Oct. 1, at 6 p.m., 2530 Hwy 80. Speaker will be Miss Faith Hatch, missionary from Burma, who will retell

some of her interesting ex-

To serve the rapidly growing citles and communities of the back country, John McQuilken, county assessor, yesterday opened a branch, 248 W. Main in Et. It will be open from 8 to 5 daily except Saturday, Sunday and holidays.

#### SCHOOL LANDS BUS ENGINES

Two new, unused White motors, complete and valued at \$1700. each, have been bought from state surplus for only \$225. each, the Alpine school board learned at its last session. This will upgrade two school

She—Darling, I saw the sweetest little hat in the store today . . .

He—Put it on and let's see what it looks like.

CAKES & PASTRIES

For Weddings, Birthdays and Special Occasions

# TASTY BAKE SHOP

144 E. MAIN H14-3686 EL CAJON

### Dr. Frank J. Bornowski, D.C.

Better Health Thru Chiropractic

H15-2169 Closed Wed.

1981 Arnold Way Alpine, Calif.

SUNDAYS & HOLIDAYS BY APPT.

#### Fatablished 1875

PERCY H. GOODWIN CO.

NOW OFFERS TO THE HEARTLAND AREA THROUGH ITS EL CAJON OFFICES COMPLETE REAL ESTATE & INSURANCE SERVICE. SALES-DEVELOPMENT - LEASING - AP-PRAISAL . FINANCING SUB. DIVISION - INSURANCE, L.ST-INGS PROMPTLY CHECKED.

#### PERCY H. GOODWIN Co.

COMPLETE PROPERTY INSURANCE SERVICE

490 N. Magnolia

H12-8871

El Caion

EYES EXAMINED . BROKEN LENS REPLACED . VISUAL TRAINING

H. DUDLEY WINN, O. D.

HICKORY 4-6129

LOUIS M. WINN, O. D. **OPTOMETRISTS** 

SI NCE 1912

120 REA AVE.

FIRST STREET NO. OF MAIN

EL CAJON. CALIF.



#### **NEW LINE- House of Randall Cosmetics**

PURE- No Wax, No Filler, No Chemicals, No Coaltar Made in Hollywood Exclusively for Health Food Stores from finest Fruit & Vegetable

# VALLEY HEALTH FOOD STORE

SHOP HERE FOR THE HEALTH OF YOUR FAMILY 133 Prescott, El Cajon H14-8447 W.L. Houghton, owner 30

1. Par 3.58

# AMERICAN HOMES, Inc.

BUILDS ON YOUR LOT Homes for every pocketbook 100% FINANCING BUILDING CONSULTANT George Huser H 1 5-360 |



FREE DEMONSTRATION!

Weinstock's

169 E. Main, El Cajon, H12-3441

WATER STORY from page 1

Colorado, and future supplies

to the southland.

At the local committee meeting last week E.L. Freeland. manager of the Heights district, and an experienced engineer, sketched the entire picture of Colorado water from its inception, giving campaign members a good idea of just what Alpine is going about to secure this invaluable supply.

The last few issues of the Sun have repeated facts, costs and figures on this proposition, and the legal notice in this issue carries it all, plus polling places, officers and

At presstime Chas. C. Price, head of the rio board, told the Sun that Flinn springs area's tax to pick up all back taxes is 51¢, as it went on the tax rolls a year ago. Alpine will pay 71¢, and each year that it delays getting allotment, the tab goes up; therefore now is the time to get in. That is the simple reason why those working for water urge all voters to get to the polls and cast their ballot for this annexation.

## Dr. Gertrude T. Ryder OPTOMETRIST

175 N. MAGNOLIA El Caion. California Phone H14-9012

# GET READY NOW! FOR THE FALL RAINS! Let Us Check Your Roofs.

WHY WALT FOR LEAKS TO MAKE TROUBLE?

KLEIN & KOECHIG **ROOFING CONTRACTORS** 

SIDING. INSULATION & WATERPROOFING

QUALITY WORKMANSHIP

FREE ESTIMATES

260 Woodman St. San Diego 14 CO4-2502 or 5563

# CLASSIFIED

FOR SALE, MISCELLANEOUS

HAND MADE ROPING SADDLE \$115. CASH. -- 6 MO. OLD PART NUBIAN DOE GOAT ... IRONER, FRIGIDAIRE MAKE. \$50. HI5-3897.

DRY EUCALYPTUS CO.RD WOOD DELI-VERED IN ALPINE. \$30. A CORD. H J 5-2716. (10-7)

MINIATURE UPRIGHT PLANO, PERFECT CONDITION. INICE FOR SMALL APT. OR TRAILER. | H | 4 - 5165.

FRIGIDAIRE RESRIGERATOR. GOOD WORKING CONDITION. 1\$50. 1H1 5- 2394.

#### MACHINERY FOR SALE

INT. TD-9 WITH HYD. DOZER AND RIPPER . . . . \$3450.00 A - C H D19 TRACTOR WITH DOZER AND DD PCU...\$4250.00 WOOLDRIDGE HD PULL RIPPER . . . . . . . . . \$750.00 HD19 AND RIPPER. . . \$5250.00. CONSTRUCTION MACHINERY CO. 2175 NEWTON SAN DIEGO. BE9 - 41 43 NITE HO9 - 8330

#### HOUSES FOR RENT

2 BR FURNISHED PRACTICALLY NEW ADULTS. \$75. 2751 HWY 80 EAST. H!5-3839.

1 & 2 BR. \$45. - \$50. UNFURN. HOUSES. GUATAY. FIREPLACES & SHADE TREES. CY6-4603 (9-16)

#### WANTED TO RENT

WANTED TO RENT, 2 OR 3 BR HOUSE FURN. NEAREST TO MURPHY'S AUTO-MOTIVE, JOHNSTOWN. H: 4-4367 OR HI3-3373. STEVE.

#### SPECIAL NOTICES

RUTH BURDETT. PIANO LESSONS HI5-2877

30¢ PER LINE PER TIME. CASH ONLY.

TO THE SUN. ALPINE. CALIF. CASH.

CHECK, COIN OR STAMPS O.K.

COUNT SIX WORDS TO EACH LINE. MAIL

LET MAC HAUL YOUR RUBBISH AND GARBAGE. H 15-24-14

ALPINE REFRIGERATION & APPLIANCE SERVICE, H14-8861, 381 N. MOLLISON, EC. (TF)

EASTGATE INSURANCE AGENCY. 6217 UNIVERSITY. JU2-5555.

ALPINE CLEANERS & U-WASH, 2223 HWY 80. CALL HI5-2242 FOR FREE PICKUP AND DELIVERY. EXPERT CLEANING, PRESSING AND FINISHED LAUNDRY SERVICE.

YARD MAINTENANCE . GARDENING PAINTING, REASONABLE RATES. CALL HI5-3003. ASK FOR SAM.

#### MONEY TO LOAN

EL CAJON FINANCE CO. 133 N. ORANGE, EL CAJON. HI 2-1651

Self-reliance and self-respect are about as valuable commodities as we can carry in our pack through life.

3 BR House on 10 acres \$100. 2 Bedroom Modern Furnished & Unfurnished Houses and Duplexes. Children. Newly Decorated and Under new Management. \$63. to \$70. CARLSTROM COTTAGES

2250 HWY 80 ALPINE HI5-3092-3328

# FLORENCE'S MARKET

Owned & Operated by Florence Clarke

Groceries - Meat - Fresh Vegetables - Liquor

2262 Highway 80

Hickory 5-2436

Alpine

#### Alpine's Fine Weather FROM OFFICIAL US STATION HERE

HIGH. 105, AVE. HIGH. 98 LOW. 68. AVE. LOW. 71 NO RAIN, SEASON .06

ELEVATION 2000 FEET WHERE THE SUNSHINE SPENDS THE YEAR

The John Findels, South Grade Road, are parents of a baby boy, born Aug. 31. Little John weighed 7-15 o2. and he has a little sister, Tani, now 5, to welcome him. Findel works at Stellardyne



GREYHOUND BUS AGENCY

Scheduled Airline Tickets To All Points

W. DUNCAN, Agent

423 E. Main, El Cajon, H14-7978

Phelps to Appeal

Byrl D. Phelps, Alpine prop-Byrl D. Phelps, Alpine propertyowner, convicted of an elections code violation in EC, says he will appeal and Judge Jos. Doerr agreed to postpone execution of a fine pending the appeal in Superior Court. He had been found guilty of distributing namphlets. of distributing pamphlets, a history of the water situation, in Alpine last year.

## Water Wells

SALES . . . SERVICE Water Wells Drilled STOCKTON PUMP & MACHINE 311 N. 2nd, El Cajon, H14-2672

PUMPS

# CARS and TRUCKS







Low, low, low prices! High trade allowances! All must be sold!

Priced From

DELIVERED IN EL CAJON TERMS! TERMS!! TERMS!!!

SAVE STILL MORE ON A BIG SELECTION OF DEMONSTRATORS CARS AND TRUCKS

850 El Cajon Blvd.



Open Evenings - Closed Sundays (Because it is Sunday)